

SEPTEMBER 2018 • SIDE 1 af 11

LONELY PLANET



scanvik

SEPTEMBER 2018 • SIDE 2 af 11



- Designed for both novices and enthusiasts
- Readers can mark off what they've seen

SCANVIK · WHOLESALE SUPPLIERS & AGENTS · PRØVENSVEJ 27 · DK-2610 RØDOVRE · DENMARK VAT NO/CVR DK-1448 8618 · TEL: +45 33 12 77 66 · FAX: +45 33 91 28 82 · MAIL@SCANVIK.DK · WWW.SCANVIK.DK DE ANFØRTE PRISER ER INKL./EXCL. MOMS. DER TAGES FORBEHOLD FOR TRYKFEJL OG PRISÆN

SEPTEMBER 2018 • SIDE 3 af 11

| scanvik NYHEDSBREV | SEPTE | MBER 2018 • SIDE 3 a |
|--|--|--|
| Mexico, Lonely Planet (16th ed. Sept. 18) ISBN 9781786570802 16th edition September 2018. 896 pages with colour highlights. Gather all your senses and dive head-first into the ancient Maya world at exquisite Palenque; sample the freshest local specialities from street food stalls and inno- vative restaurants; and soak in the colours of Oaxaca City's fiestas, architecture, and arts scene. | kr. 279,00 kr. 223,20 | Mexico Hereitare |
| Middle East, Lonely Planet (9th ed. Sept. 18) ISBN 9781786570710 9th edition September 2018. 672 page with colour highlights Wonder at the mighty Pyramids of Giza, the last surviving ancient wonder; watch the sun set over the honeycombed magic of Petra; and explore tree-lined boulevards and exquisite blue-tiled mosques in Esfahan, Iran. All with your trusted travel companion. | kr. 289,00 kr. 231,20 | Middle East |
| New Zealand, Lonely Planet (19th ed. Sept. 18) ISBN 9781786570796 Uncrowded, green, peaceful and accepting, New Zealand is the ultimate escape - packed with sublime forests, moun- tains, lakes, beaches and fjords. Fully revised and updated, this 19th edition of New Zealand is our most comprehensive and information-rich guide to the country - designed for travellers with a sense of adventure, who are interested in getting off the beaten track. | kr. 249,00 kr. 199,20 | Aote aroa) |
| New Zealand's North Island, Lonely Planet (5th ed. Sept. 18) ISBN 9781786570833 5th edition September 2018. 480 pages with colour highlight Glide through turquoise waters past pods of orcas in Bay of Islands; try black-water rafting in astonishing Waitomo Caves; and sample craft beer and check out the arts scene in cool little Wellington. | kr. 209,00 kr. 167,20 rs. | New Zealand's North Island Table a Maid |
| New Zealand's South Island, Lonely Planet (6th ed. Sept. 18) ISBN 9781786570826 6th edition September 2018. 384 pages with colour highlight Kayak and swim the crystal-clear waters of glorious Abel Tasman National Park; cruise through a world-renowned collage of waterfalls, verdant cliffs and peaks, and dark cobalt waters in Milford Sound; and hike on the Fox Glacier to see crazy valleys and spectacular ice flows. | | New Zealand's South Island (To Walpouramu) |

scanvik

SEPTEMBER 2018 • SIDE 4 af 11



scanvik


SEPTEMBER 2018 • SIDE 5 af 11













scanvik

SEPTEMBER 2018 • SIDE 6 af 11





SCANVIK · WHOLESALE SUPPLIERS & AGENTS · PRØVENSVEL 27 · DK-2610 RØDOVRE · DENMARK VAT NO/CVR DK-1448 8618 · TEL: +45 33 12 77 66 · FAX: +45 33 91 28 82 · MAIL@SCANVIK.DK · WWW.SCANVIK.DK





scanvik

SEPTEMBER 2018 • SIDE 7 af 11



SCANVIK · WHOLESALE SUPPLIERS & AGENTS · PRØVENSVEJ 27 · DK-2610 RØDOVRE · DENMARK VAT NO/CVR DK-1448 8618 · TEL: +45 33 12 77 66 · FAX: +45 33 91 28 82 · MAIL@SCANVIK.DK · WWW.SCANVIK.DK

BRADT TRAVEL GUIDES

NYHEDSBREV

Rwanda, Bradt Travel Guide (7th ed. Sept. 18)

ISBN 9781784770969 Now into its seventh edition, and written by Philip Briggs, the world's leading writer of guidebooks to Africa, Bradt's Rwanda has been the go-to guide for visitors to this historical and resurgent `land of a thousand hills' for nearly two decades, and it continues to be in a class of its own when it comes to in-depth information on this emerald slice of Central Africa. With freshly researched and updated details on developments across the country, Bradt's Rwanda includes information on the ongoing revival and rhino repopulation of Akagera National Park, up-to-date maps of rapidly modernising Kigali, and a newly expanded chapter on excursions into the neighbouring DRC.

kr. 260,00 kr. 208,00




CICERONE

Walking on Madeira: 60 mountain and levada routes on Madeira and Porto Santo (3rd ed. Aug. 18)

ISBN 9781852848552

A walking guide to the islands of Madeira and Porto Santo. Selection of varied day-walks exploring Madeira's network of levadas (water channels) as well as routes across steep and rugged mountains, with slopes of bare rock or laurisilva 'cloud' forest. The neighbouring island of Porto Santo offers easy walking and a sandy beach.

Author Biography: Paddy Dillon is a prolific outdoor writer with over 90 guidebooks to his name, and contributions to 40 other publications. Paddy has visited Madeira several times over the years, exploring extensively and enjoying the vast variety of walking routes and landscape types around the islands. **kr.248,00** kr. 198,40



DIVERSE

Atlas Obscura Explorer's Guide for the World's Most Adventurous Kid,

The team behind the #1 bestselling Atlas Obscura presents

a kid's illustrated guide to more than 150 of the world's most mesmerizing and mysterious wonders, both natural and manmade, in 47 countries and on every continent on earth! When you're a kid, reading a book that makes the world feel

more vast, mysterious, and magical can be one of the most thrilling experiences in the world. The book takes young readers on a trip around the planet to discover its most

mesmerizing and mysterious wonders.

The (HB) ISBN 9781523503544

kr. 189,00 kr. 151,20





SEPTEMBER 2018 • SIDE 9 af 11

| INSIGHT GUIDES | | |
|--|---------------------------------|--|
| Hawaii, Insight Guide (14th ed. Sept. 2018) ISBN 9781780056968 14th edition September 2018. This newly updated edition of Insight Guide Hawaii (with free app and eBook) is ideal for travellers seeking immersive cultural experiences - In-depth on history and culture: travellers can enjoy special features on Hawaii's people, cuisine, music and hula as well as all the outdoor activities on offer, all written by local experts. | kr. 249,00 kr. 199,20 | |
| Madagascar, Insight Guide (1st ed. Oct. 2018) ISBN 9781786716965 1st edition October 2018. This brand new edition of Insight Guide Madagascar (with free app and eBook) is ideal for travellers seeking immersive cultural experiences | kr. 279,00 kr. 223,20 | HADAGASCAR |
| New Zealand, Insight Guide (12th ed. Sept. 2018) ISBN 9781786717986 12th edition September 2018. From deciding when to go, to choosing what to see when you arrive, this is all you need to plan your trip and experience the best of New Zealand, with in-depth insider information on must-see, top attractions like Rotorua, Rakiura National Park and Otago, and hidden cultural gems. | kr. 249,00 kr. 199,20 | |
| Rome, Insight Guide (10th ed. Sept. 2018) ISBN 9781786718006 10th edition September 2018. From deciding when to go, to choosing what to see when you arrive, this Insight Guides book is all you need to plan your trip and experience the best of Rome, with in-depth insider information on must-see, top attractions like the Colosseum, and hidden cultural gems like Trastevere. | kr. 219,00 kr. 175,20 | EXCEPT OF CALLER CITY CALLER |
| ROTHER WALKING GUIDES | | |
| Algarve, Rother Walking Guide ISBN 9783763348251 2. udgave september 2018. 208 sider gennemillustreret i farver med mange farvefotos. Vandrekort i målestoks- forhold 1:50 000. Bogen beskriver 53 af de bedste vandreture i det sydligste Portugal. | kr. 190,00 kr. 152,00 | Algarve |



SEPTEMBER 2018 • SIDE 10 af 11

ROUGH GUIDES

Chile, Rough Guide (7th ed. Oct. 18)

ISBN 9780241311653

7th edition October 2018. Discover this dazzling, diverse South American country with the liveliest and most comprehensive guidebook onthe market. Whether you plan to sail around the glaciers of Patagonia or soakyour bones in volcanic hot springs, taste wines in the picturesque Maule Valleyor wonder at the mysterious Easter Island moai, The Rough Guide to Chile and Easter Island will show you the idealplaces to sleep, eat, drink, shop and visit along the way.

Korea, Rough Guide (4th ed. Oct. 18)

ISBN 9780241311677

4th edition October 2018. Discover Korea with the most incisive and entertaining guidebook on the market. Whether you plan towander between bustling markets and malls in Seoul, island-hop the West Seaarchipelago or set foot in infamous Pyongyang, The Rough Guide to Korea willshow you the ideal places to sleep, eat, drink, shop and visit along the way.

Peru, Rough Guide (10th ed. Nov. 18)

ISBN 9780241311714

10th edition November 2018. Discover this fascinating South American country with the most incisive and entertaining guidebook on the market. Whether you plan to go wildlifespotting in the jungle, explore lofty Inca citadels or indulge in a pisco sour (or three), The Rough Guide to Peru will show you the ideal places to sleep, eat, drink, shop and visit along the way.

ROUGH GUIDE POCKET

Pocket Bruges, Rough Guide (1st ed. Oct. 18)

ISBN 9780241325124

Discover these picture-perfect Belgian cities with the most incisive and entertaining travel guide on the market. You can take this handy, pocket-sized book out with you anywhere, any time. Whether you plan to admire medieval Flemish art and modern masterpieces, explore on foot, by bike or canal boat, or simply track down the best beer and chocolate, Pocket Rough Guide Bruges and Ghent will show you the ideal places to sleep, eat, drink, shop and visit along the way.

kr. 245,00 kr. 196,00

kr. 245,00

kr. 196,00

kr. 235,00 kr. 188,00

kr. 130.00

kr. 104,00









SEPTEMBER 2018 • SIDE 11 af 11

SUNFLOWER

Azores, Landscapes of (8th ed. Sept. 18)

ISBN 9781856915120 This thoroughly revised Eighth edition is a must for anyone planning a walking holiday in the Azores, and a useful companion for anyone planning to explore the Azores by car. 5 car tours (on São Miguel, Terceira and Faial), 60 long and short walks, 21 picnic suggestions 136 pages + two touring maps; plans of Ponta Delgada (São Miguel), Angra do Heroísmo (Terceira) and Horta (Faial), large-scale (1:50,000) topo maps 8th edition 2018.


TRAILBLAZER

Tour du Mont Blanc (2nd ed. Aug. 18) ISBN 9781905864928

Practical, all-in-one guide to walking the Mont Blanc trail with trail maps, where to stay and eat, and public transport information. At 4810m (15,781ft), Mont Blanc is the highest mountain in western Europe, and one of the most famous mountains in the world. The trail (105 miles, 168km) that circumnavigates the massif, passing through France, Italy and Switzerland, is the most popular long distance walk in Europe. Includes: 60 maps - 12 town and village plans and 50 large-scale walking maps - at 1:20,000 - showing route times, gradients, where to stay, interesting features. Walking directions, tricky junctions, places to stay and eat, points of interest and walking times are all written onto the maps themselves in the places to which they apply. **kr. 199,00** kr. 159,20

kr. 219,00

kr. 175,20





scanvik