LONELY PLANET

California, Lonely Planet (9th ed. June 21)

ISBN 9781787016699

NEW pull-out, passport-size 'Just Landed' card with wi-fi, ATM and transportation info - all you need for a smooth journey from airport to hotel. Planning tools for family travelers - where to go, how to save money, plus fun stuff just for kids. What's New feature taps into cultural trends and helps you find fresh ideas and cool new areas our writers have uncovered.

kr. 249,00 kr. 199,20




Caribbean Islands, Lonely Planet (8th ed. Jan. 22)

ISBN 9781787016736

From setting sail from Tortola to feeling the music in Cuba, this passport to the Caribbean Islands provides the most advice on what to see and skip, and what hidden discoveries await you. 896 pages in full colour.


kr. 249,00 kr. 199,20



Florida, Lonely Planet (9th ed. June 21)

ISBN 9781787015692

Lonely Planet's Floridais your passport to the most relevant, up-to-date advice on what to see and skip, and what hidden discoveries await you. Snorkel in the Keys, explore the magic of Walt Disney World resort, and marvel at Miami's art deco masterpieces; all with your trusted travel companion. Get to the heart of Florida and begin your journey now!



Istanbul, Lonely Planet (10th ed. June 21)

ISBN 9781786577979

Lonely Planet's Istanbulis your passport to the most relevant, up-to-date advice on what to see and skip, and what hidden discoveries await you. Shop in the colourful bazaars, visit the majestic Aya Sofya basilica, or take a ferry to the Black Sea; all with your trusted travel companion. Get to the heart of Istanbul and begin your journey now!

kr. 219,00 kr. 175,20



Miami & the Keys, Lonely Planet (9th ed. June 21)

ISBN 9781787017177

Lonely Planet's Miami & the Keysis your passport to the most relevant, up-to-date advice on what to see and skip, and what hidden discoveries await you. Take in art deco masterpieces, spot alligators in the Everglades, and marvel at the blue waters of the Florida Keys; all with your trusted travel companion. Get to the heart of Miami & the Keys and begin your journey now!

kr. 219,00 kr. 175,20




LONELY PLANET BEST OF

Best of California, Lonely Planet (2nd ed. June 21)

ISBN 9781787015333

Full-color images throughout. Highlightsand itineraries help you tailor your trip to your personal needs and interests. Insider tips to save time and money and get around like a local, avoiding crowds and trouble spots. Essential infoat your fingertips - hours of operation, phone numbers, websites, transit tips, prices. Honest reviews for all budgets - eating, sightseeing, going out, shopping, hidden gems that most guidebooks miss

kr. 249,00 kr. 199,20



LONELY PLANET BEST TRIPS

California's Best Trips, Lonely Planet (4th ed. June 21)

ISBN 9781787013506

Discover the freedom of open roads while touring California with Lonely Planet's California's Best Trips, your passport to up-to-date advice on uniquely encountering California by car. Featuring 33 amazing road trips, from 2-day escapes to 2-week adventures, you can experience the majesty of Yosemite, encounter towering redwoods in Big Sur, or soak up the sun on SoCal's beaches, all with your trusted travel companion. Get to California, rent a car, and hit the road!

kr. 239,00 191,20




Great Britain's Best Trips: 36 Amazing Road Trips, Lonely Planet (2nd ed. June 21)

ISBN 9781786576286

Discover the freedom of the open road with Lonely Planet's Great Britain's Best Trips. This trusted travel companion features 36 amazing road trips, from 2-day escapes to 2-week adventures. Wind through majestic Welsh mountains, visit quaint English villages, and cruise grand Scottish moors. Get to Great Britain, rent a car, and hit the road!

kr. 239,00 kr. 191,20



USA's Best Trips, Lonely Planet (4th ed. June 21)

ISBN 9781787017894

Discover the freedom of the open road with Lonely Planet's USA's Best Trips. This trusted travel companion features 51 amazing road trips, from 2-day escapes to 2-week adventures. Cruise down the California Coast, gaze up at the Rocky Mountains, or immerse yourself in New England's history. Jump in the car, turn up the tunes, and hit the road!

kr. 239,00 kr. 191,20



LONELY PLANET POCKET

Miami Pocket, Lonely Planet (2nd ed. June 21)

ISBN 9781787017436

Lonely Planet's Pocket Miami is your passport to the most relevant, up-to-date advice on what to see and skip, and what hidden discoveries await you. Bask on beaches, enjoy the world-famous nightlife and marvel at art deco architectural gems; all with your trusted travel companion. Get to the heart of the best of Miami and begin your journey now!

kr. 119,00 kr. 95,20



BRADT TRAVEL GUIDES

Sao Tome and Principe, Bradt Tavel Guide (3rd ed. May 21) ISBN 9781784770976

Bradt's Sao Tome and Principe is the only standalone guide to Africa's second-smallest country, considered by some to be the centre of the world as it is the site of the closest point to the intersection of the Greenwich Meridian and the Equator. In this comprehensively updated third edition, Kathleen Becker, regular tour leader for a major tour operator on Sao Tome, and Sean Connolly, who first visited and fell in love with Sao Tome in 2015 and has been raving about ever since, provide priceless insider information to the best spots for sleeping, eating and drinking, hiking, watersports, turtle-watching and rainforest hikes.

kr. 260,00 kr. 208,00




CICERONE

Trekking the Robert Louis Stevenson Trail: The GR70 through the Cevennes/Massif Central (3rd ed. Mar. 21)

ISBN 9781852849184

Robert Louis Stevenson's 'Travels with a donkey in the Cevennes' is a classic of travel literature. The GR70 long-distance trail is based on the author's route, allowing walkers to follow in the footsteps of Stevenson and his four-legged companion Modestine through the beautiful Cevennes region on the edge of France's Massif Central. The route is ideal for both first-time trekkers and more experienced hikers, covering around 272km of gently undulating countryside from Le-Puy-en-Velay to Ales. It can be completed in under a fortnight.

kr. 229,00 kr. 183,20



Walking in the Salzkammergut: the Austrian Lake District: 30 walks in Salzburg's lakes and mountains (1st ed. Mar. 21)

ISBN 9781852849962

Guidebook of 30 stunning day walks in the beautiful Salzkammergut lake district of Austria. Easy to get to from Linz and Salzburg, the area is studded with lakes and bristling with mountain peaks, and has a great range of waymarked trails, from lakeside strolls to challenging mountain walks. The routes in this book are within the capabilities of any reasonably fit walker, many are suitable for family hiking, and cablecars and lifts can often be used to make walks shorter or easier. Walks range from 6 to 16km and a simple grading system makes it easy to choose the right one.

kr. 229,00 kr. 183,20



Walking in Zermatt and Saas-Fee: 50 routes in the Valais: Mattertal and Saastal (1st ed. Apr. 21)

ISBN 9781786310750

Guidebook describing 50 varied walks in the Valais region in the heart of the Swiss Alps. The graded day walks based around the popular resort towns of Zermatt and Saas-Fee explore the Mattertal and Saastal valleys and the surrounding mountains. Ranging from 4 to 18km, the easily accessible routes make use of the area's extensive network of well-made mountain paths and its lift system. There are walks here to suit all tastes, from low-level lake walks or easy strolls up to mountain restaurants, through to serious mountain outings on steep and rocky trails.


kr. 183,20

WALKING
ZERA
SAAS



Walking the Via Francigena pilgrim route - Part 3: Lucca to Rome ISBN 9781786310798

An indispensable guidebook to the final 400km of the Via Francigena from Lucca to Rome. This is the most popular stretch of the pilgrim route connecting Canterbury to the Vatican City. Crossing Italy's heartland, this last section of the Via Francigena goes through two of Tuscany's loveliest cities, Lucca and Siena, and visits medieval San Gimignano, Monteriggioni and Radicofani. Divided into 18 day stages, the route is suitable for any averagely fit walker.



CULTURE SMART!

Culture Smart Iceland: The essential guide to customs & culture (1st ed. June 21)

ISBN 9781787029040

The volcanic island of Iceland has erupted on to the world travel scene in recent years. With striking scenes of steaming turquoise geysers set among rugged snowy peaks, miles of black sand beaches, and the majesty of the northern lights, one can only wonder what took so long. But what of the people who call this remote North Atlantic island home? Behind a stoic veneer lies a proud, industrious, and egalitarian people, whose straightforwardness and ability to wing-it have seen them thrive in this beautiful but unforgiving environment. Culture Smart! Iceland will take you to the heart of this plucky Nordic nation.

kr. 139,00 kr. 111,20

kr. 249,00

kr. 199,20



DIVERSE

Island Vegaatlas - Iceland Road Atlas 1:200.000

ISBN 9789979675075

This road atlas has a scale of 1:200 000. In addition to 50 pages of road maps, the Road Atlas contains several theme maps covering accommodation, camping sites, museums, swimming pools and golf courses. There is also a comprehensive place-name index with over 15,500 entries. The format of the atlas makes it very easy for use in a car: it unfolds to a width of about 60 cm that gives an excellent overview of a large tract of land. The Road Atlas comes in a handy box. Language: Languages: Icelandic, English, German and French.

kr. 369,00 kr. 295,20





ROUGH GUIDES

Scottish Highlands & Islands, Rough Guide (9th ed. Jan. 22) ISBN 9781789195545

Features of this travel guide to Scottish Highlands and Islands:

- Detailed regional coverage: provides practical information for every kind of trip, from off-the-beaten-track adventures to chilled-out breaks in popular tourist areas
- Honest and independent reviews: written with Rough Guides' trademark blend of humour, honesty and expertise, our writers will help you make the most from your trip to Scottish Highlands and Islands

kr. 215,00 kr. 172,00

